

WETLANDS IN A COMPLEX WORLD

JUNE 3-8, 2012 Orlando Florida, USA



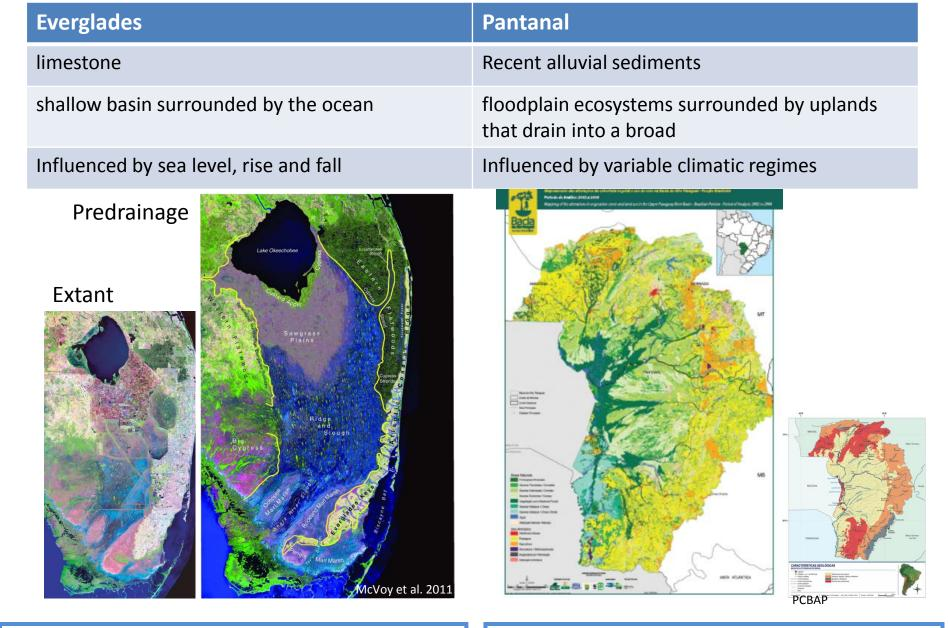
Landscape ecology approaches for the conservation of Pantanal and Everglades vegetation



C. Nunes da Cunha¹² and J.Richards³



¹Universidade Federal de Mato Grosso, Cuiabá,MT,Brazil ²Brasilian Institute of Science and Technology of Wetland, CNPq, Brazil ³Florida International University, Miami, FL, USA



The Everglades originally area of approximately 12,000 km²

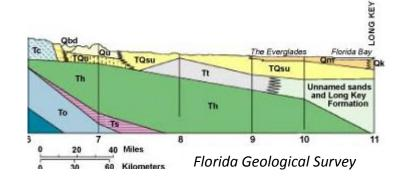
The Pantanal Brasil side covered an area of approximately 140,000 km²

Bedrock : Limestone sediments


Topography and vegetation parallel to direction of flow (ridge/slough/tree island)

Recent alluvial sediments

Water river: direction of the river and channels, lakes paleo rivers; N-S; L-O. Rain water, eg., the termite mounds don't have directions"







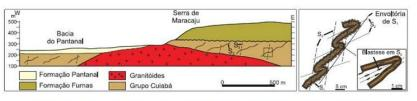
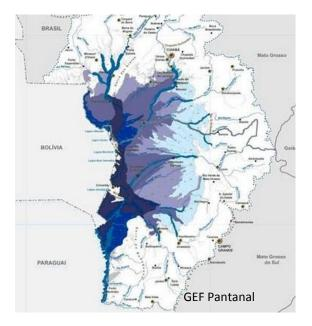


FIGURA 7. A) Perfil geológico esquemático do Maciço Coxim, Grupo Cuiabá e as demais litologias; B) Esquema ilustrativo das fases deformacionais e suas relações espaciais. MANZANO et al 2008



Pantanal

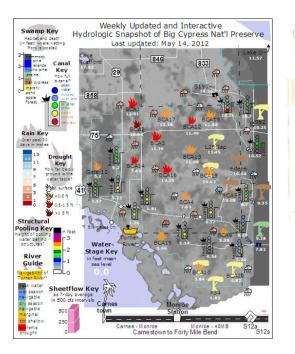
Everglades FIRE

Pantanal FIRE

well documented from mid twentieth century

Began to be recorded in 2007







Report T-619 Fire History and Fire Records for Everglades National Park 1948–1979



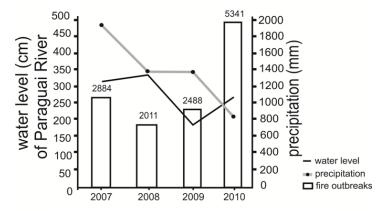


Fig. 3 Fire frequency, precipitation and water level fluctuation in the Pantanal. Precipitation data for Cuiabá from Instituto Nacional de Meteorologia (INMET), water level data for Ladario from Agência Nacional de Águas (ANA), and number of fires from Instituto Nacional de Pesquisas Espaciais (INPE), for the period of 2007–2010 from satellite NOAA-15

W. J. Junk , C.Nunes da Cunha (2012)

Fire has a natural role in shaping plant communities in both ecosystems, but the role of this driver is not fully understood in either.

Identified Hierarchy of Ecological Habitats: 8 primary classes, up to 6 levels within a class

Rutchey et al. (2006); see also Fitz and Trimble (2006) apud William J. Mitsch, Lawrence E. Band, and Carl F. Cerco (2007)

USGS

South Florida Information Access

publications > open file report > OFR 2006-1240 > figure & table list > table 1 > shrubland

Table 1. Vegetation classification descriptors table - Shrubland

Class	Raster ID	Name	Level	Description	Location	Reference
s			1	High-density stands of small trees and/or shrubs (>50% tree/shrub canopy cover) with heights less than five meters. Exception: Mangrove shrubs less than or equal to 2 meters are scrub - see scrub section.	Found throughout Florida.	
SM	310000	Mangrove Shrubland	2	Regularly flooded shrublands that are typically found along sativater shorelines, including Black Mangrove (<i>Avicennia</i> germinans), White Mangrove (<i>Laguncularia</i> racemosa), Red Mangrove (<i>Rhicphana</i> mangle), Buttonwood (<i>Concarpus erectus</i>), and Sea-Oxeye (<i>Barrichia</i> spp). Canopy heights are generally less than five meters and greater than two meters.	Found along coastal Florida.	
SMa	311000	Black Mangrove Shrubland	3	Black Mangrove (Avicensia germinans) dominant shrubland. Black magrove is dittutiguishable from other mangrove species by leaves with gravish undersurfaces, by green, flattened "lima bean-like" first, by dark to blackish bark, and by the presence of numerous short breathing roots projecting vertically from the ground below and around the tree.	Found along coastal Florida. Predominates in the upper part of the instrtial zone and into the irregularly flooded higher elevations; common forest fringing Florida Bay along Snake Bite in EMP; sometimes found on higher drier soils than the red or white mangrove. However, it can be found amongt any of the other Mangrove communities.	
SMb	312000	Sea-Oxeye Shrubland	3	Sea-Oxeye (Borrichia arborescens) dominant shrubland.	Typically found in coastal areas of BISC and southern EVER where tidal flooding is common.	
SMC	313000	Shrubland with sparse Cocoplum (Chrysobalanus icaco),		Buttanwood (Conocarpus evercut) dominant shrubbandi, often mixed with sparse Cocopies (Chysobalanica, Coco, Wax Myrtle (Myrica cerifera), and/or Red Mangrove (Rhizophora mangle).	Generally coastal in distribution, normally found along the landward edge of the mangrove zone and along the edges of hammocks bordering the transition zone between freshwarer and satuvater environments; thriving in areas that are only occasionally subjected to tild washing (e.g., occasionally subjected to tild washing (e.g., southern Florida and the Keys; more asj- itically found along the bottowscofridge in ERP and around Coot Bay, However, It can be found amongt any of the other Mangrove communities.	
SMI	314000	White Mangrove	3	White Mangrove (Laguncularia racemosa) dominant shrubland.	Found along coastal Florida. Occurs throughout	

Table 1. Vegetation classification descriptors table - Marsh

Class ID	Raster ID	Name	Level	Description	Location	Reference
M	500000	Marsh	1	staminoid and/or herbaceous emergent or floating vegetation in hallow water that stands at or above the ground surface for much of he year.	Found throughout Florida.	
MS	510000	Salt Marsh	2	A marsh consisting of salt tolerant graminoid and/or herbaceous vegetation.	Found along coastal Florida.	
MSG	511000	Graminoid Salt Marsh	3	Graminoid dominated salt marsh.	Found along coastal Florida.	
MSGd	511100	Saltgrass	4	Saltgrass (Distichlis spicata) dominated salt marsh.	Found in salt marshes and flats, brackish habitats and wet marl near the coast; frequent to common, throughout coastal Florida.	
MSG)	511200	Block Rush	4	Black Rush (Juncus roemerianus) dominated salt marsh.	Commonly found in tidal marshes; typical of southwest BICY and southern mainland BISC.	
MSGm	511300	Keysgrass	4	Keysgrass (Monanthocloe littoralis) dominated salt marsh.	Found in salty shores, tidal flats and salt marshes; frequent, coastal south, central, and north Florida.	
MSGs	511400	Cordgrass	4	Sand Cordgrass (Spartina bakeri) and/or Gulf Cordgrass (S. spartinae) dominated salt marsh.	Commonly found in tidal marshes. However, Spartina bakeri can also be found in freshwater marshes.	
MSGp	511500	Dropseed	4	Dropseed (Sporobolus spp.) dominated salt marsh.	Common throughout coastal Florida.	
MSH	512000	Herbaceous Salt Marsh	3	Herbaceous dominated salt marsh.	Found along coastal Florida.	
MSO	513000	Open Salt Marsh	3	Open water dominated salt marsh often with a mix of sparse graminoids and/or herbaceous salt marsh vegetation, such as Black Rush (Juncus roemerianus) and/or Cordgrass (Spartina spp.).	Found along coastal Florida.	
MSS	514000	Succulent Salt Marsh	3	Succulent dominated salt marsh.	Found along coastal Florida.	
MSSb	514100	Saltwort	4	Saltwort (Batis maritima) dominated salt marsh	Found bordering salt ponds, marshes, salt flats and fringes of mangrove mud; common along Snake Bite in EVER.	
MSSs	514200	Glasswort	4	Glasswort (Salicornia spp.) dominated salt marsh.	Found in salt and brackish marshes and flats; throughout coastal regions of Florida; common along Snake Bite in EVER.	
MSSe	514300	Sea Purslane	4	Sea Purslane (<i>Sesuvium</i> <u>spp.</u>) dominated salt marsh.	Found on beaches, dunes, marshes and marsh banks, salt flats and meadows, mangrove fringes, and other wet open places; throughout coastal Florida.	

Pantanal

Identified Hierarchy Ecological Habitats: 5 hydrological status, 52 habitats

Catia Nunes da Cunha & Wolfgang J. Junk (2011)

5. A PRELIMINARY CLASSIFICATION OF HABITATS OF THE PANTANAL

133

Table 5.1 Preliminary classification of the habitats of the Pantanal

Hydrological	Functional unit	Mesohabitat with botanical characterization (when possible)			
status					
1. Permanent a	iquatic systems				
1.1 Standing water					
1.1.1	Fresh water	Mesohabitats of all functional units of 1.1:			
		Open water, vegetated shorelines, vegetation-free			
		shorelines, substrate-defined patches, macrophyte-			
		defined patches (Eichbornia crassipes, E. azurea,			
		Oseycaryum cubense, Salvinia auriculata and many others			
	1.1.1.1 Oxbow lak	KCS .			
	1.1.1.2 Large depr	ression lakes at the border of the Pantanal			
	1.1.1.3 Medium si	zed depression lakes inside the Pantanal			
	1.1.1.4 Small lakes	s of paleo-fluvial activity			
1.1.2	2 Saline water				
	1.1.2.1 Salinas (no	or few macrophytes, mainly Oscillatoria, Aphanothee,			
	Anabaenops	sis (Cianobacteria)			
1.1.3	8 Artificial systems				
•	1.1.3.1 Reservoirs				
	1.1.3.2 Ponds (e.g.	, excavation ponds and trenches along earth roads)			
1.2 Runn		· · · · ·			
1.2.1	River channels acc	cording to river order			
	1.2.1.1 Central	Substrate defined patches			
0	1 11				

Swamp systems (soils permanently or for long periods saturated or covered with water)

5.1	Swamp systems predominantly covered with herbaceous vegetation
	5.1.1 Swamps in the transition zone to the upland arrado (marshy grasslands)
	Schizachyrium tenerum, Echinolaena inflexa, Loudetia flammida, Erianthus asper
	and many others
	5.1.2 Swamps in the Pantanal (brejos)
	5.1.2.1 Swamps with Cyperus giganteus (Pirizal)
	5.1.2.2 Swamps with Thalia geniculata
	5.1.2.3 Swamps with Canna glauca (caitezal)
	5.1.2.4 Swamps with high species diversity
	5.1.3 Dense periodically floating islands (Batumes) Oxycaryum cubense, Ludwigia
	nervosa and many others
5.2	Swamp systems covered with herbaceous plants and trees
 	5.2.1 Swamps with Mauritia fexnosa (Buritizal)

Ecological Habitats

1-Ridge/slough/tree island, 2&3-Pinelands, 4-Tropical hammock, 5-Coastal mangroves









Pantanal

Ecological Habitats

1-Cordilheira, 2-Corixo, 3-lagoas, 4- isolated hills

Catia Nunes da Cunha & Wolfgang J. Junk (2011)





Fig. 12.2 Landscape units of theNorthern Pantunal near Poeone: Remains of paleolevees (ardiditor and aplie), termite savanna (ampe de manufane), and swamps (irrigin) during falling water levels. The centres of the swamps are still shallowly flooded and become swamps only during the dry season. Foto: Google Earth,





Vegetation types

Sawgrass marsh, water lily slough, sawgrass prairie and cypress domes, cypress swamp, mangrove forest



Pantanal

vegetation types

Swamps & marsh; Flooded grasslands; termite savanna; decidual forest



Everglades native species

Typha domingensis, Salix caroliniana

Pantanal native species

Vochysia divergens, Combretum laxum, Curatella americana, Byrsonima orbigyniana






Dynamic Expansion of *Byrsonima orbignyana* e *Curatella americana* in termite savannas C. Pereira 2012

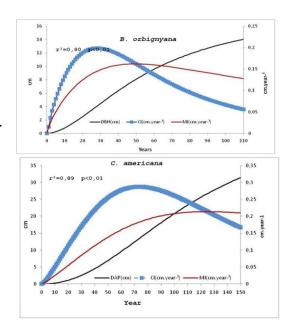


(15) 1 ha sampling plots



woody vegetation islands

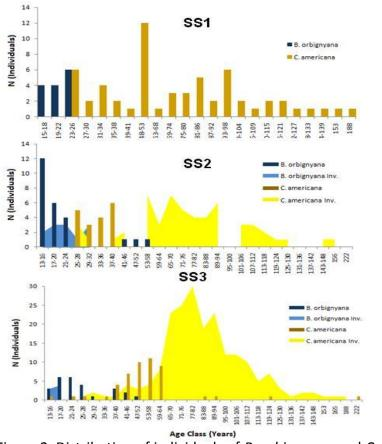








Dynamic Expansion of B. orbignyana and C. americana







Results The dendrocronological dating show the **B**. **orbignyana** appears in 1977,

and *C. Americana* with peaks between 1920 (89-94 years) and 1927 (77-82 years) And show to be related with the hydrological multiannual periods

Figure 2. Distribution of individuals of *B. orbignyana* and *C. americana* by age (years), stand stage 1 (SS1), 2 (SS2) and 3 (SS3). The bars represent the individuals sampled over the murunduns and the shaded areas represent the invasion of species over the natural grasslands in Pantanal de Poconé, MT.





Expansion of Combretum laxum in flooded grasslands F. H. Barbosa (2011)

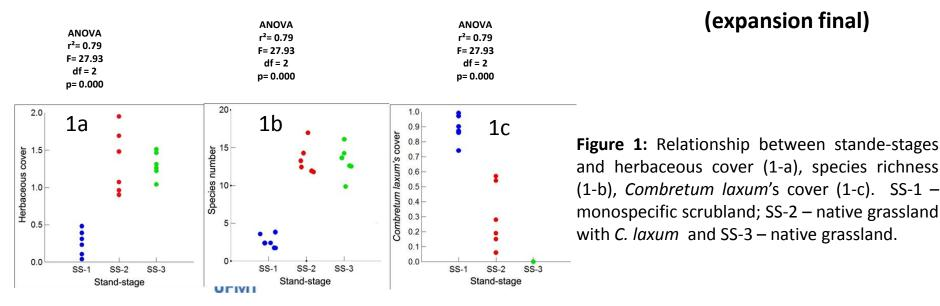


Seral-stage 1

Native grassland

(without woody expansion)

Seral-stage 3 monospecific Combretum scrubland (expansion final)



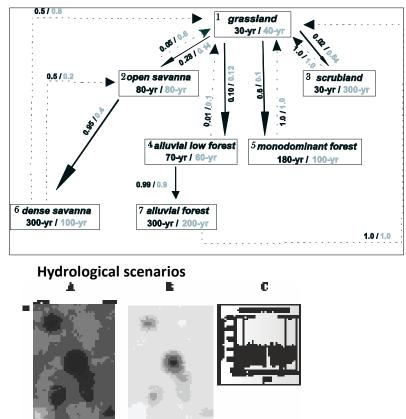
Seral-stage 2 Native grassland with C. laxum (expansion in progress)





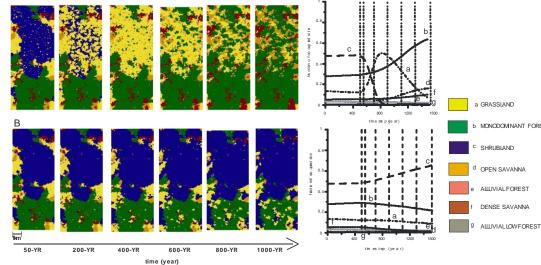
Simulated expansion/retraction of wetland vegetation types under different hydrological scenarios (J. Arieira et al juarieira@ufmt.br)

Conceptual Successional Model





Simulated spread of seven vegetation types under wetter and drier hydrological years



-


Everglades Exotic Species

Pantanal Exotic Species

Melaleuca quinquenervia, Lygodium microphyllum

Brachiaria subquadripara

In both ecosystems, increased human activity and environmental disturbance have led to exotic plant invasions





Everglades : spread models

Spore dispersal and simulated expansion of Lygodium microphyllum

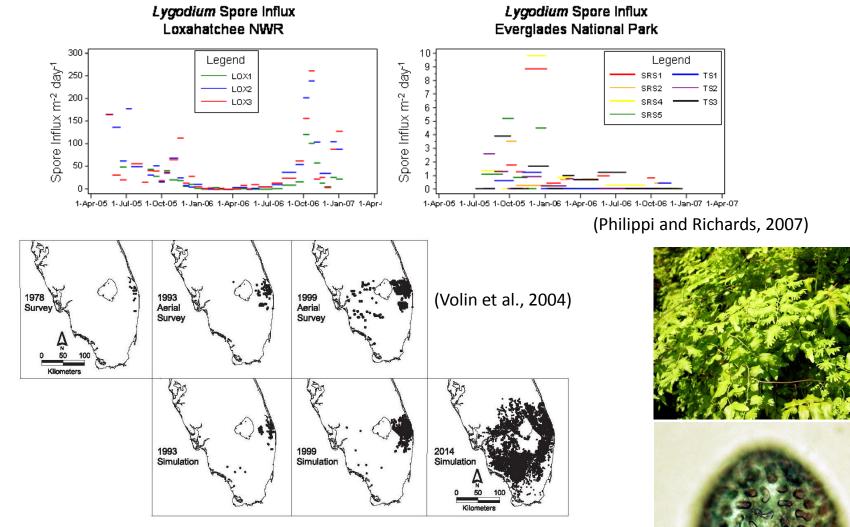


Figure 5 Actual and simulated spread of *L. microphyllum* across southern Florida from 1978 to 2014. Actual infestations are from a survey conducted in 1978 (Nauman and Austin, 1978) and from a series of aerial transects flown by the South Florida Water Management District every two years from 1993 through 1999. Aerial transects ran east to west from the Atlantic Ocean to the Gulf of Mexico and were spaced at 4.0 km intervals from central to southern Florida. Simulations shown are from independent model runs for 1978 through 1993, 1993 through 1999 and 1999 through 2014.

prospects for

Thematics

collaborative research

Everglades

CTN 220

Pantanal

The process of spread and retraction of populations x multi-year regime.

What lessons from the experience of research with Invasive exotic plant savama landscapes?

Pantanal

Plants

1&2-sawgrass flowers, 3-Liatris and cabbage palm, 4-marlberry, 5water lily and bladderwort, 6-pickerel weed, 7-horned bladderwort Pott&Pott (1994)



